






Alpine Carpathian Corridor (AKK) - UPDATES



Meeting of the Carpathian Convention Implementation Committee (CCIC), Vienna, 5 December 2012











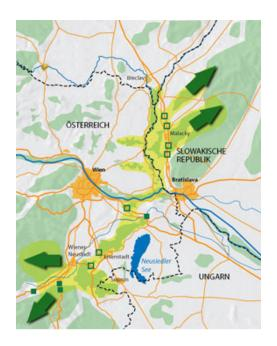
Snapshot

Funded under Crossborder programm: Austria – Slovakia

Project clusters: AKK Basic – AKK Centrope

The aim of the Alpine-Carpathian Corridor project is to safeguard the ecological connectivity between the Alps and the Carpathians, within the Centrope region. Migration and genetical exchange among wildlife populations shall be secured. The project shall strengthen conservation management for the protected areas along the Alpine Carpathian Corridor and neighbouring habitats.

Extension until ending 2012!















Highlights of the project

- Corridor models
- Web GIS database
- Technical documentation for wildlife passages
- Planning towards construction of green brides in AT/SK, involvement of highway companies
- Workshops/Trainings
- Memorandum of Understanding (MoU) → UNEP Vienna ISCC













Recent outputs/results

- Joint Final Conference with "Ramsar-SKAT", 5 December 2012, Schloss Orth
- Opening of the cycling trail along the corridor (Senica – Mönichkirchen - Wechsel)
- Elaboration of "Strategic Action Plan"
- Construction of green bridge in Austria/Göttelsbrunn: 2013
- Securing of financing for green bridge in Slovakia/D2, Moravský Ján → technical documents: technical study, documentation for decision for greenbridge (Sept 12), documentation for building permit (sched. Nov 12)











Actionplan





Target group: policy and decision makers at local, regional and transnational level, conservation practitioners, planners, scientists and interest groups

Content: Comprehensive Compilation of necessary actions to preserve and reestablish ecological networks.

Team:

Editors: Daphne & WWF

Contributions: Project team + experts

Advisory board: experts







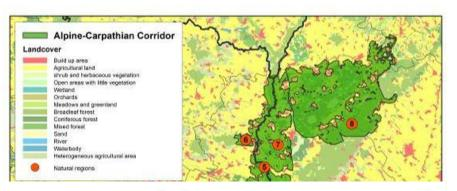


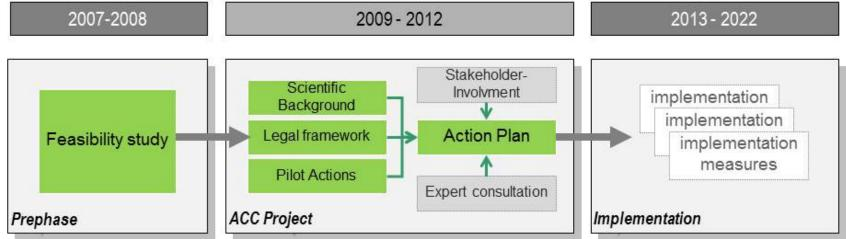


Scope











Natural regions along the Alpine-Carpathian Corridor:

- 1. Rosalia hills
- 2. Leitha hills
- 3. Maria Ellend forest
- 4. Danube floodplain National Park
- 5. Morava floodplain
- 6. Matzner forest
- 7. Forested area between Záhorská Ves and Malacky
- 8. Záhorská Nízina and Záhorsky Bor

Alpine Carpathian Corridor





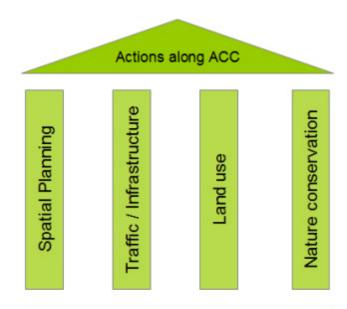


Table of contents





- Summary, Preamble, Introduction
- Vision-Goal-Objectives
- Approach
- Geografical description of ACC
- Policy framework
- Scientific basis
- General measures
- Milestones, Glossary, Bibliography,
- Catalogue of (specific) measures



Monitoring, Communication, Funding, Partnership and Coordination







Procedure





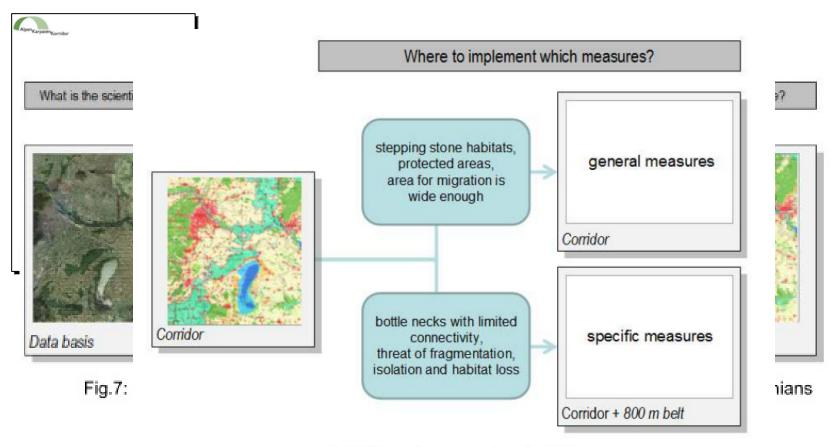


Fig.12: Types of measures along the ACC







Vision – Goal





VISION

The Alpine-Carpathian Corridor Project envisions inter-connected landscapes between the mountain ranges of the Alps and Carpathians, where biodiversity is preserved for future generations on a local as well as regional level. The resilience of ecological processes is enhanced and ecosystem services are maintained. Ecological networks, such as the Alpine-Carpathian Corridor, contribute to viable populations of wildlife and sustain a healthy and attractive environment for residents.







Vision - Goal





GOAL

By 2022, the corridor between the Alps and the Carpathians is restored and fully permeable for moving species. The interlinking of the remaining network of habitat patches and hereby the ecological connectivity between the two mountain ranges is secured through measures in the field of spatial planning, transport infrastructure, sustainable land use/management and nature conservation. Residents benefit from the ecological networks gaining attractive recreational areas.











Milestone: International Conference on the ACC – Signature of the MoU

30. January 2012, Hotel Borik, Bratislava

Organisation: UNEP
Vienna – ISCC,
MoE, MoT of
Slovakia









Internationale Konferenz über den Alpen Karpaten Korridor Unterzeichnung des Memorandum of Understanding (MoU)

> 30. Jänner 2012 Hotel Bôrik, Bôrik 1628/15, 81102 Bratislava

Programm

10:00 - 10:15	ERÖFFNUNG DER KONFERENZ (KULTURELLE VERANSTALTUNG)
10:15 - 10:35	Begrüssungsworte • Jan FIGEE (Erster Stellvertretender Premierminister, Minister für Transport, Bou und Regionalentwicklung der slowakischen Republik) • Jäzsef Napy (Minister für Umwelt der slowakischen Republik) • Map, Horndi Gperer (Leiter des Interim Sekretariats der Karpatenkonvention - UNEP Wien)
10:35 - 11:00	"Naturschutz überwindet Grenzen" Dr. Stephan Pernkopf (Landersat für Umwelt, Landwirtschaft und Energie des Landes Niederästerreich, AKK Lead Partner) "Raumordnung – die Zukunft des Lebensraums sichern" Mag. Korl Wilfing (Landersat für Bildung, Jugend und Raumordnung des Landes Niederästerreichs, AKK Lead Partner)
11:00 - 11:30	UNTERZEICHNUNGSZEREMONIE
11:30 - 12:00	Pressekonferenz
12:00 - 13:00	Buffet
13:00 - 15:00	Einblick und Jüngste Ergebnisse aus dem AKK Projekt * "Die Notwendigkeit für ökologische Konnektivität" – Ing. Valachovič Dušan, State Nature Conservancy of the Slovak Republic * "Die GIS- Modellierung des Korridorverlaust" – Mng. Franz Suppan, Universität für Bodenkultur Wien * Grünbrücken- grüne Zukunt". D. Diethard Trummer, ASFNAG, Mgr Barbora Sozanská/ Ing. Daniela Okuliarová, NDS * Sicherung ökologische Korridore im Rahmen der Raumplanung" –





















Memorandum of Understanding

Features:

- Strong political commitment (General declarations and individual declarations) towards safeguarding of corridor
- Multi-sectoral approach (respective Ministries/Highway companies)
- bilingual:Slovak/German easy understandable for common public













GEMEINSAME ABSICHTSERKLÄRUNG

über den Alpen - Karpaten Korridor

VYHLÁSENIE O SPOLOČNOM ZÁMERE

k alpsko – karpatskému koridoru

30, 01, 2012

Bratislava, Slowakei Bratislava, Slovensko

Landesrat für Umwelt, Landwirtschaft und Energie Niederösterreichische Landesregierung/ Krajinský radca pre životné prostredie, pôdohospodárstvo a ergiu krajinskej vlády Dolného Rakúska

Karl WILFING

Landesrat für Bildung, Jugend und Raumordnung Niederösterreichische Landesregierung/ Krajinský radca pre vzdelávanie, mládež a územné plánovanie krajinskej vlady Ochrého Rakúska

My Andreas LIEGENFELD

Landesrat für Landwijtschaft, Umwelt - und Naturschutz Burgenländische Landesregierung/ Krajinský radca pre poľnohospodárstvo, životné prostredia a ochranu prírody krajinskej vlády,Burgendlandska

Helmut BIELER

Landesrat für Finanzen, Straßenbau und Kultur Burgenländische Landesregierung/ Krajinský radca pre financovanie, výstavbu ciest a kultúru krajinskej

Alois SCHEDL

Vorstandsdirektor der Autobahnen- und Schnellstraßen-Finanzierungs AG / predseda predstavenstva Autobahnen- und Schnellstraßen-Finanyierungs AG

/////////
Klaus SCHIERHACKL

Vorstandsdirektor der Autobahnen- und Schnellstraßen-Finanzierungs AG / predseda predstavenstva Autobahnen- und Schnellstraßen-Finanzierungs AG

Ján FIGEĽ

Prvý podpredseda vlády a minister dopravy, výstavby a regionálneho rozvoja Slovenskej republiky/ Erster Stellvertretender Premierminister, Minister für Verkehr, Aufbau und

Regionalentwicklung der Slowakischen Republik

József NAG

minister životného prostredla Slovenskej republiky/ Úmweltminister der Slowákischen Republik

Pavol FREŠO predseda Bratislavského samosprávneho kraja /

Vorsitzender des Selbstverwaltungskreises

V-2. Tupor Mikuš

predseda Trnavského samosprávneho kraja/

Ján KOTUĽA

predseda predstavenstva a generálny riaditeľ Národnej diaľničnej spoločnosti, a.s. /Vorstandsvorsitzender und Generaldirektor der Národná diaľničná spoločnosť, a.s.

Chon

Viktória CHOMOVÁ

členka predstavenstva Národnej diaľničnej spoločnosti a.s./ Vorstandsmitglied der Národná diaľničná spoločnosť, a.s.












International Conference on AKK – Impressions
















The way ahead ...

- Ending of AKK Basic/Centrope Dec 2012, planned add-on
- → Implementation of the MoU, establishment of long-term sustainability of the projects (e.g. ad hoc WG)
- Crossborder-Programme/ funding period 2014 -2020, development of projects in implementation of MoU and Strategic Action Plan
- AKK as source of inspiration for similar bilateral projects in other parts of the Carpathian region













Enhanced Outreach of project

- Global level: Promotion at various global meetings, Rio+20, inclusion in UNEP Annual Report 2012
- EU level: Flagship-project of the EUSRD, RegioStars awards 2012 finalist (category: sustainable growth) and other awards, flagshipproject Finalreport of EU project on Green Infrastructure, IENE Award 2012, (Infra Eco Network Europe (IENE)















KONTAKTDETAILS/ KONTAKTNÉ ÚDAJE

Mr. Harald Egerer/ Mr. Matthias Jurek

Interim Secretariat of the Carpathian Convention UNEP Vienna/ ISCC Vienna International Centre E-mail:

harald.egerer@unvienna.org or matthias.jurek@unvienna.org













Thank you for your attention!

