

Restoring and managing ecological corridors in mountains as the green infrastructure in the Danube basin

Carpathian Convention Implementation Meeting
12-13 December 2019
Hildegard Meyer, WWF CEE

Project co-funded by European Union Funds (ERDF, IPA)



### **Project in numbers**

- Duration: June 2018 May 2021
- 11 Partners from 6 EU countries (ERDF)
- 2 Partners from Serbia (IPA)
- 10 Associated Strategic Partners (ASP)
- Coordinated by: WWF International Danube-Carpathian Programme - Romania
- Value: ~ 2.46 million euros



Danube-Carpathian region is one of the Europe's last remaining strongholds for the large carnivore species: gray wolf, Eurasian lynx and brown bear







### Why ConnectGREEN?



- Biodiversity
- Wildlife movement/ dispersal routes
- Stability and resilience of ecosystems
- Ecosystems services
- Regional prosperity



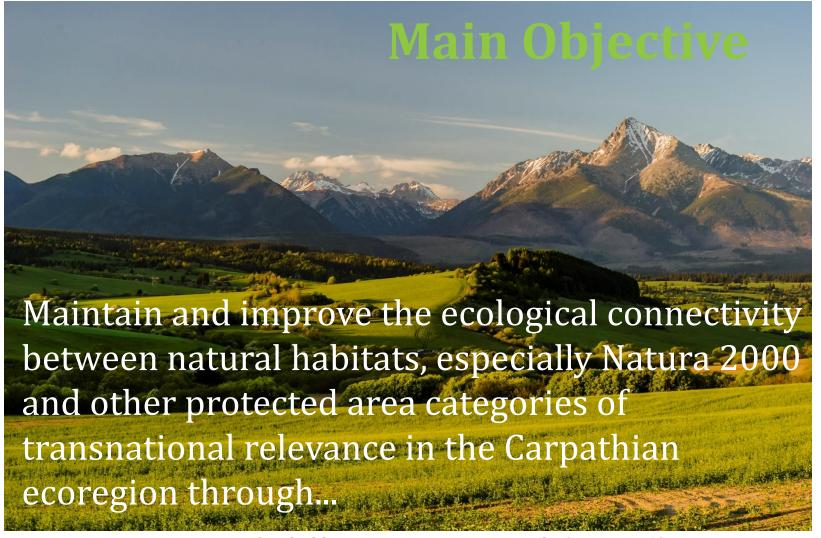
### **Policy Context**

The integrated planning for transport and other infrastructure works prioritized by public policies and international regulations ...

- •EU Strategy for the Danube Region
- •EU 7th Environmental Action Plan
- •EU 2020 Biodiversity Strategy
- •EU Strategy on Green Infrastructure
- •TEN-T Trans-European Network of Transport
- Carpathian Convention (an its relevant Protocols)
- •EU New Deal for Nature

... demands a balanced infrastructure development taking into account the nature conservation for generating durable solutions







### **Specific Objectives**

- 1. Eco-corridors and connectivity gaps identified in the Carpathians
- 2. Capacity for identifying and managing eco-corridors improved
- 3. Identify and implement strategic directions and instruments/practices in order to promote the value of ecological connectivity, in particular of large carnivore corridors, among planners and decision makers



### **Pilot Areas**







### Main outputs & status

- Guidelines on reducing conflicts in corridor areas
- Ecological corridors database for the Carpathians and in more detail for the pilot areas
- Decision support tool
- Action plans for mitigating threats to corridors
- Networking: CNPA Conference, multi-sectoral meetings, cooperation with other mountainous regions, e-learning training courses



### Main outputs & status







## Your support is needed!

- Feedback for draft outputs! You will be contacted.
- Strategy on the identification, preservation and management of eco-corridors in the Carpathians – in preparation, planned to be up for adoption at COP6 2020
- CNPA Conference call on CNPA SG members
- Multi-sectoral meetings at the Carpathian Convention level.





Project co-funded by European Union Funds (ERDF, IPA) www.interreg-danube.eu/connectgreen



### **NEW!!! DTP3 SaveGREEN proposal**

# Safeguarding the functionality of transnationally important ecological corridors in the Danube basin

- Based on and complementary to TRANSGREEN, ConnectGREEN & HARMON
- Focus on ecological connectivity in areas with transport infrastructure as barriers and bottlenecks
- Monitoring methodology for structural and functional eco-connectivity
- Reaching out to stakeholders necessary to maintain continuation of ecological corridors across to bottleneck areas (e.g. agriculture, forestry, water management)
- Capacity building program for authorities and workshops
- Policy activities related to EU, EUSDR and Carpathian Convention, standardization
- 13 Project Partners and 21 Associated Strategic Partners from AT, BG, CZ, FR, GE, GR, HU, RO, SK, UA; Jun 21 May 2022; Budget: approx. EUR 2.7 Mio





Project co-funded by European Union Funds (ERDF, IPA) www.interreg-danube.eu/connectgreen