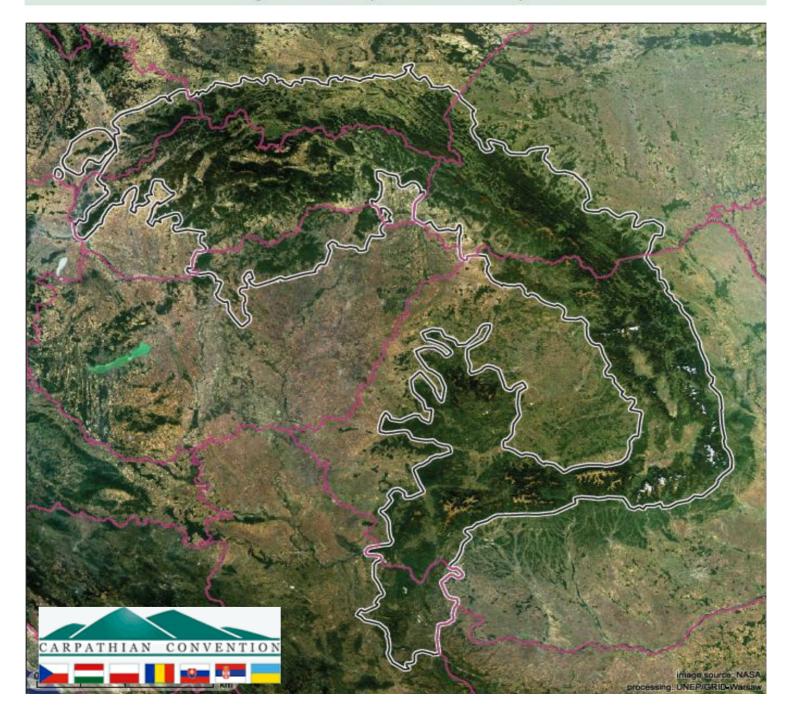


Figure 1.3 The Carpathians seen from space







#### **Alpine-Carpathian Partnership**

Transfer of the experiences from the Alpine Space to the Carpathians



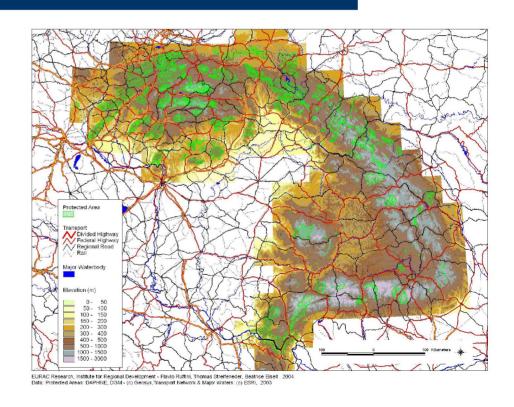






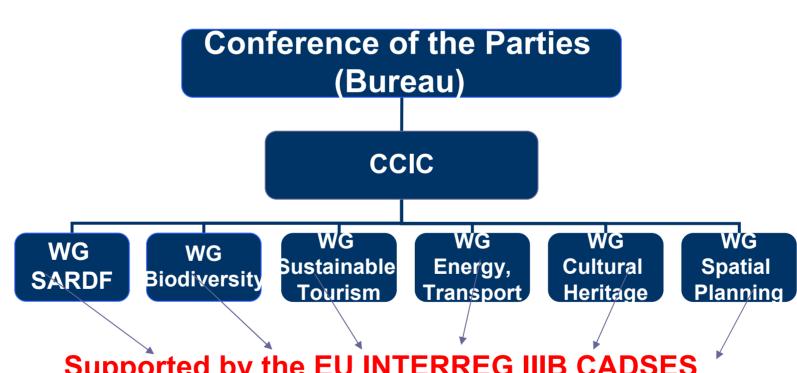
# The integrated approach for sustainability

- Biodiversity
- Spatial planning
- Water / river basins
- Agriculture and forestry
- Transport and infrastructure
- Tourism
- Industry and energy
- Cultural heritage and traditional knowledge





#### **Current Institutional Structure**



Supported by the EU INTERREG IIIB CADSES
Carpathian Project
Integrative Policies, Strategies, Instruments



### Interreg IIIB Carpathian Project

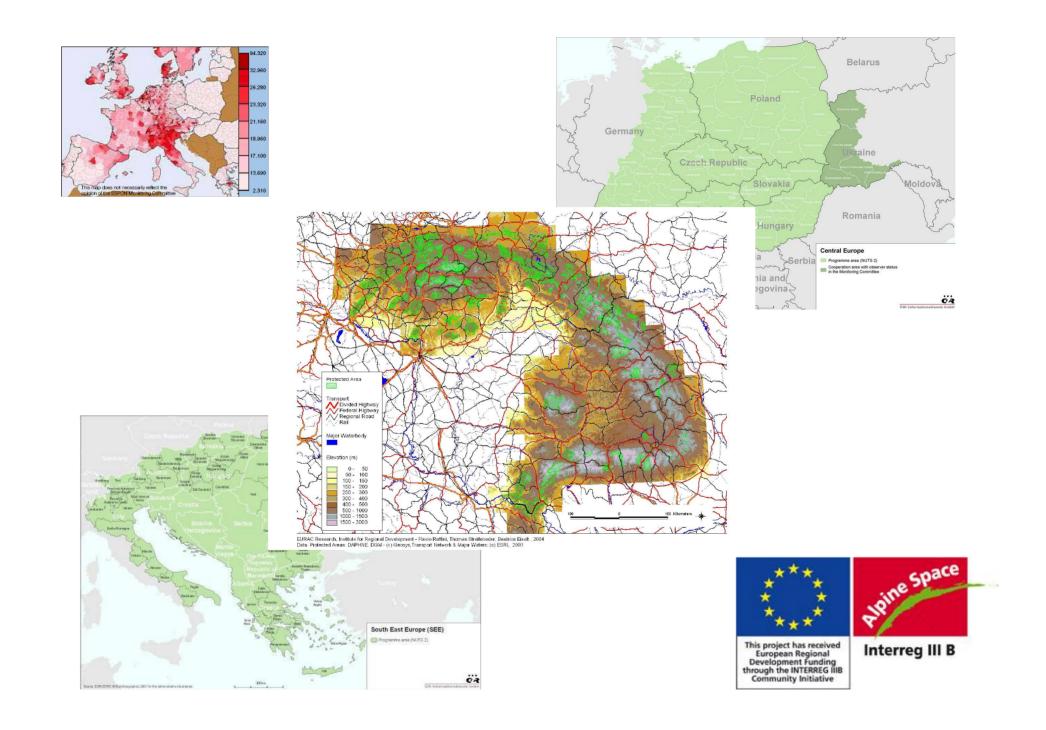


- Lead Partner UNEP-Vienna ISCC
- > 18 partners
- > 10 countries
- > 36 months

- Basic Data Platform
- General Strategic Process
- Integrative Policies, Guidelines and Instruments
- Education and Awareness for the future
- Transfer of Experiences SME's in the Mountainous Areas
- Coordination, Management and Progress Consolidation

#### Project ends in August 2008





#### **European Parliament resolution**

COM(2007)0354
10 April 2008 on the
Commission Green Paper on
"Adapting to climate change in Europe- options for EU action"

Commission to cooperate with existing regional initiatives, such as the Alpine Convention and the Carpathian Convention, to make the best possible use of existing knowledge gained through such initiatives;











## Welt-Umwelt-Tag 2008

Eine Podiumsdiskussion in Kooperation mit





