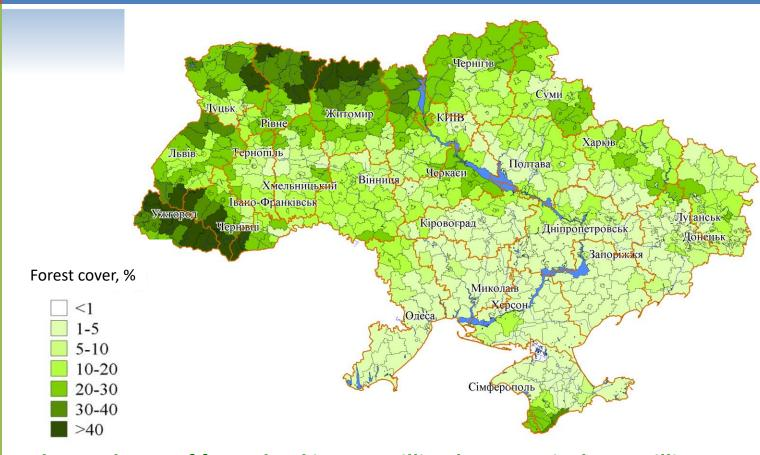




## Forest cover of administrative-territorial units in Ukraine

Forests are distributed unevenly across the country. They are concentrated mainly in Polesie and Ukrainian Carpathians

Despite of a rather small forest ratio Ukraine takes 9th place in forest area rate in Europe and 6th place on growing stock rate

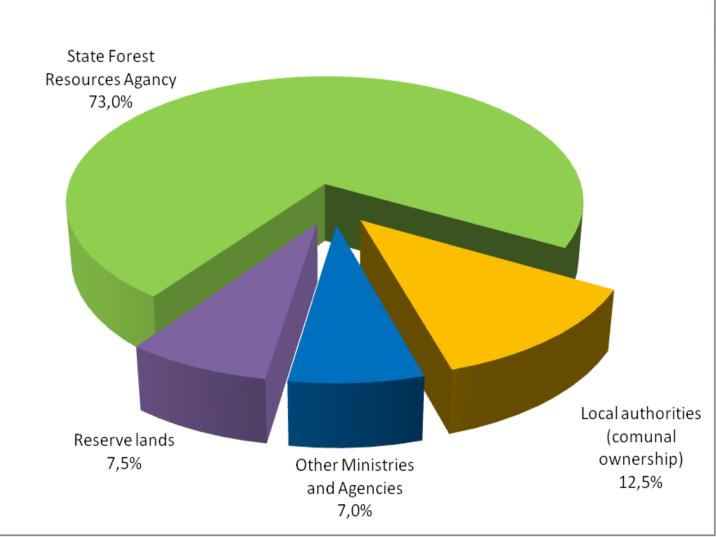


The total area of forest land is 10.4 million hectares, incl. 9.6 million hectares of forested land



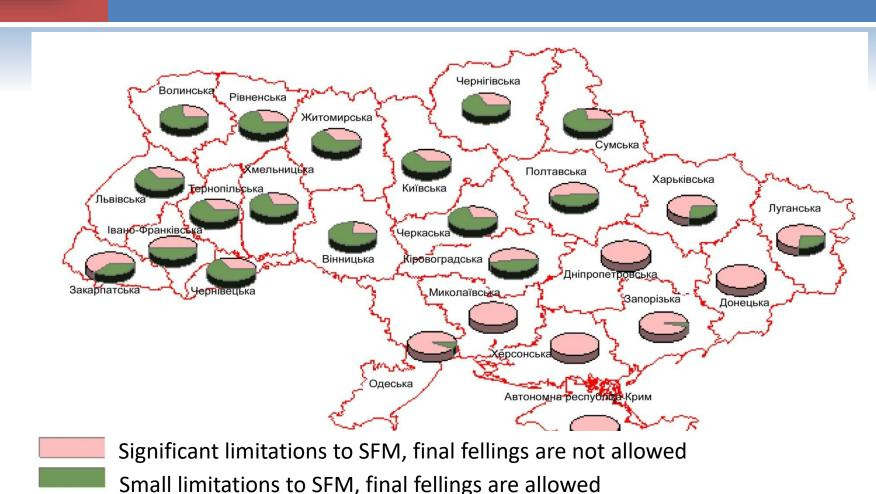
### Forest ownership







## Share of forest with limitation to forest management practice



Almost 50% of Ukrainian forests have significant limitation to SFM



# THE MAIN ACHIEVEMENTS OF 2021



- Approved Strategy of forest sector development
- Started process of optimization of number of state forest enterprises
- Strengthened work on forest landscape restoration
- Strengthened transparency on forest related information/digitalisation
- Started National Forest Inventory

### 24<sup>th</sup> of February – the war started

Military activities of various intensities took place on the territory of 2,9 M ha of forest lands





#### 24<sup>th</sup> of February – the war started











### Main challenges of forest rehabilitation



Mines and forest fires



Destroyed properties/equip ments and forest seed base + destroyed forest biodiversity and research base



Strict legislation and reality of war time



Necessary new forest management planning, resources for restoration of forest and biodiversity

