




Ecological connectivity and spatial planning in the Carpathians

Kluszkowce, 22 - 24 October 2014

Václav Hlaváč

Nature Conservation Agency of the Czech Republic




The Carpathians are still an area of extreme natural beauty and unique richness of biodiversity......



Carpathians - still low-fragmented area - the last true wilderness in Central Europe with thriving populations of large carnivores and many other species







However, building of new transport infrastructure, growing intensity of traffic and spreading of new development go very fast also in Carpathians



Rapid development causes that most of animal migration routes are irreversibly broken, the landscape becomes fragmented and original ecological connectivity is destroyed.

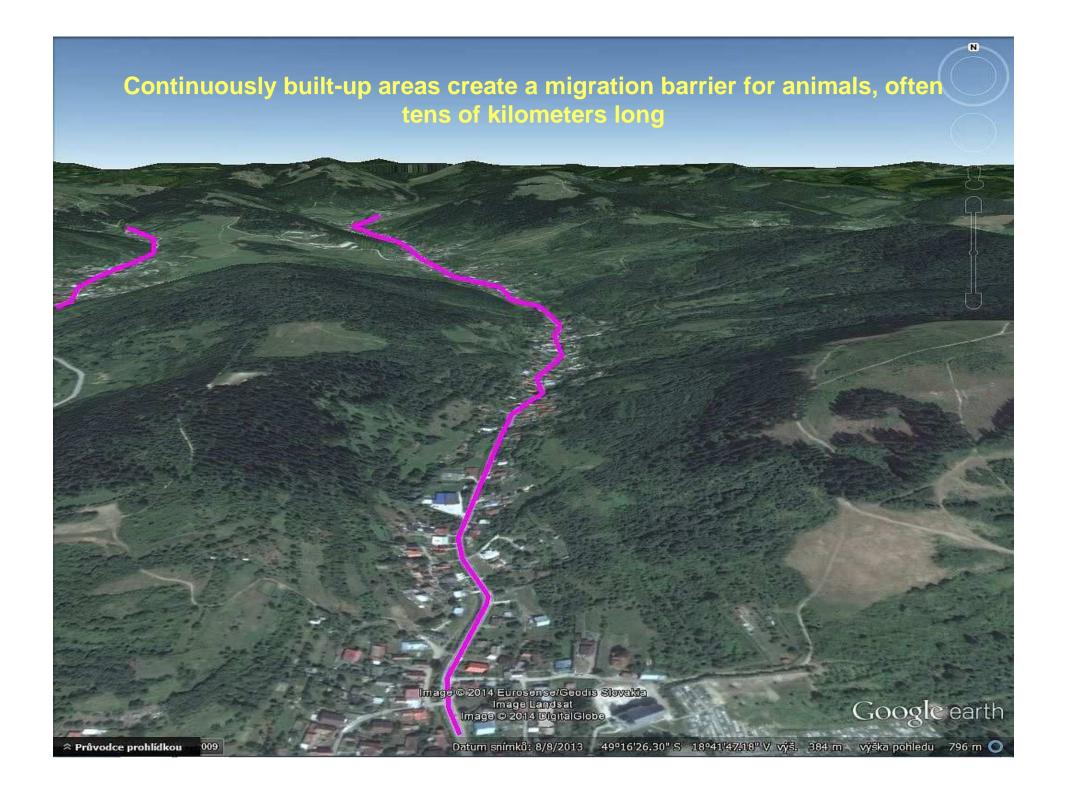










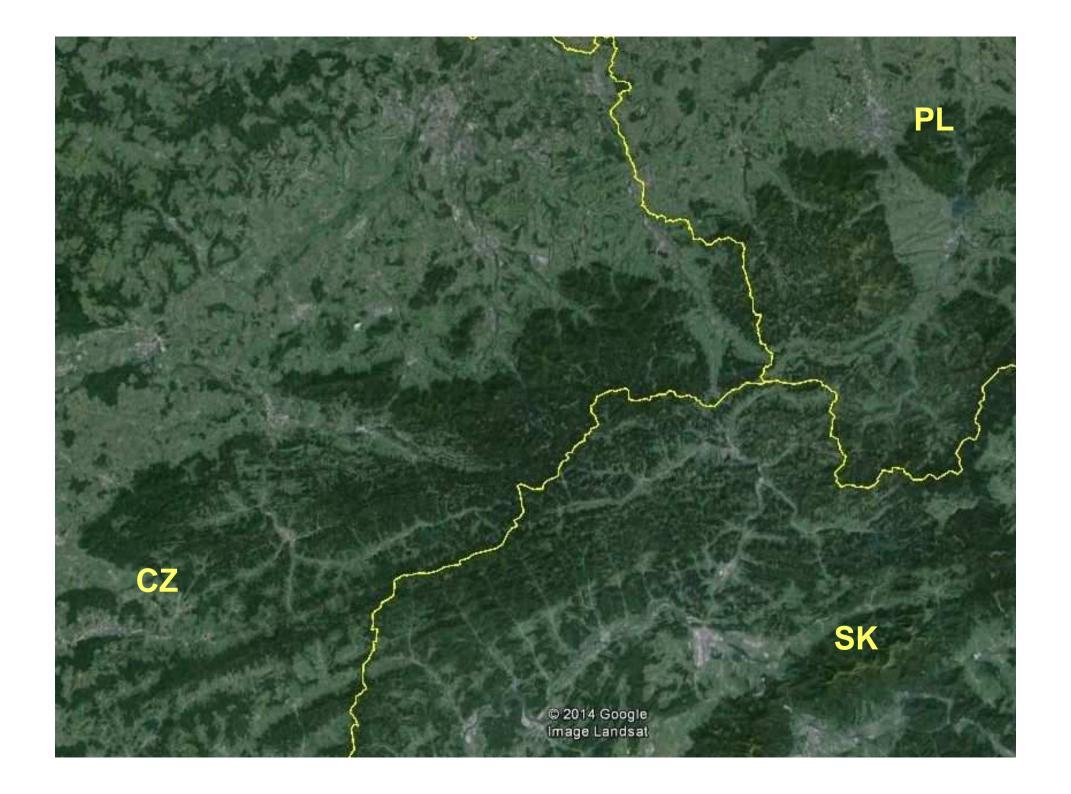


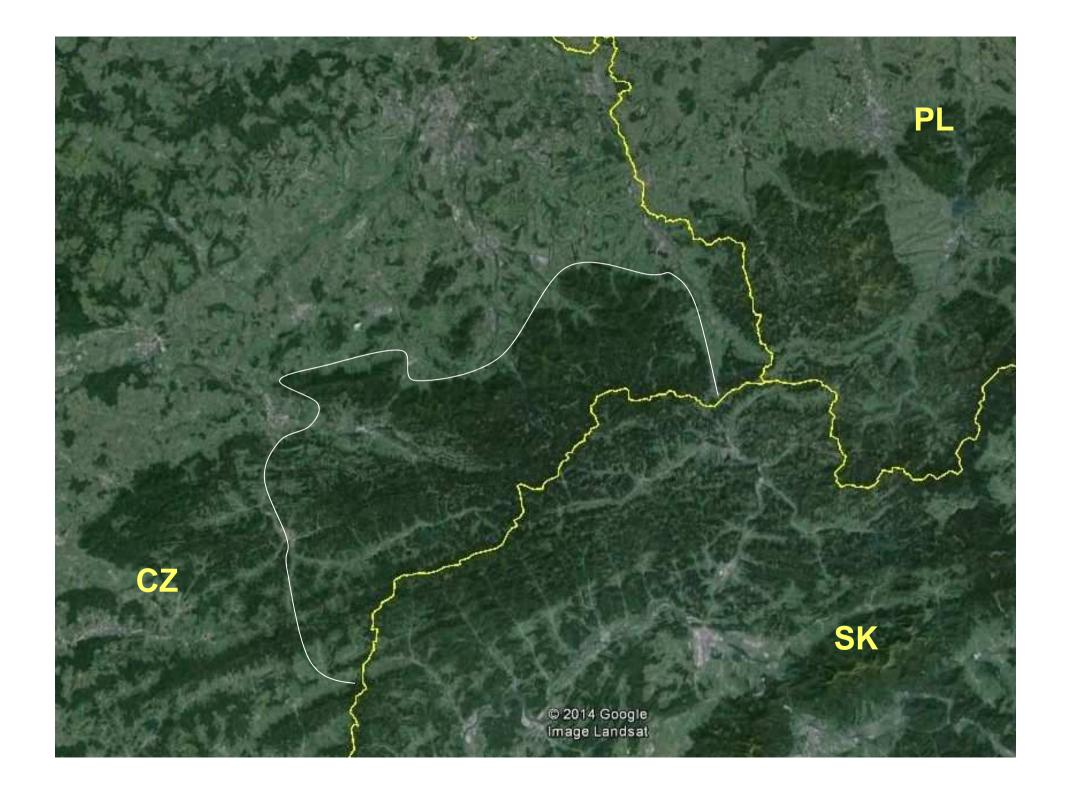


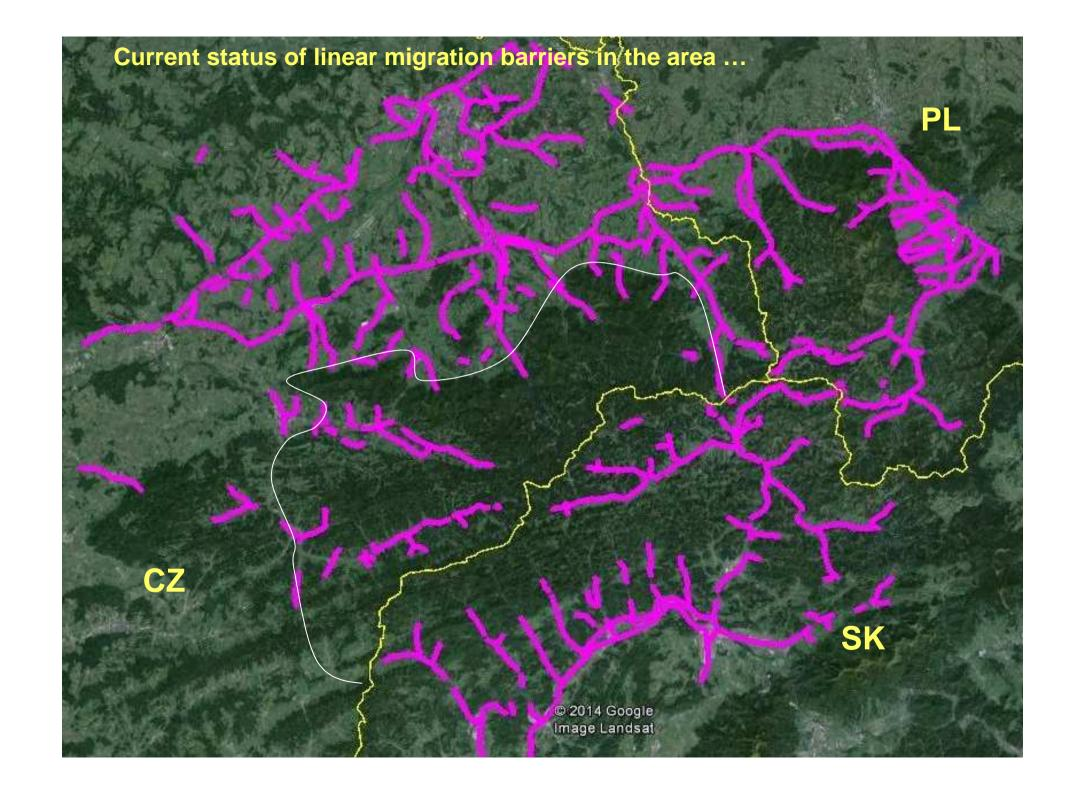


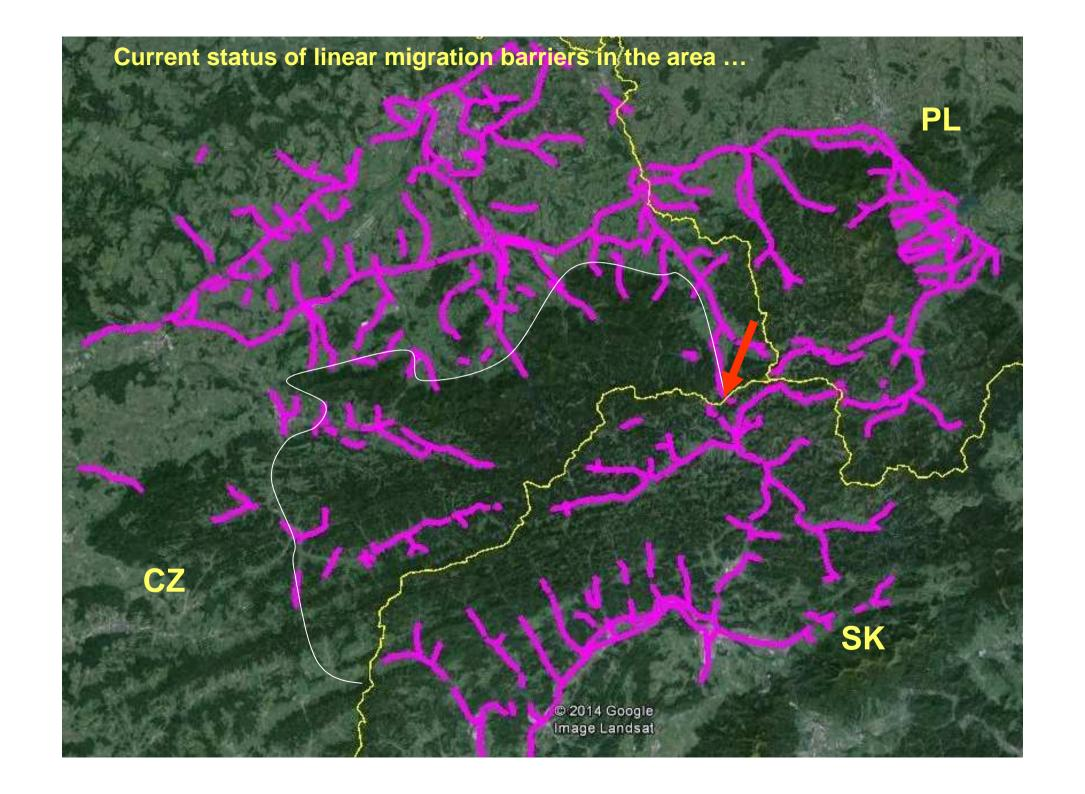




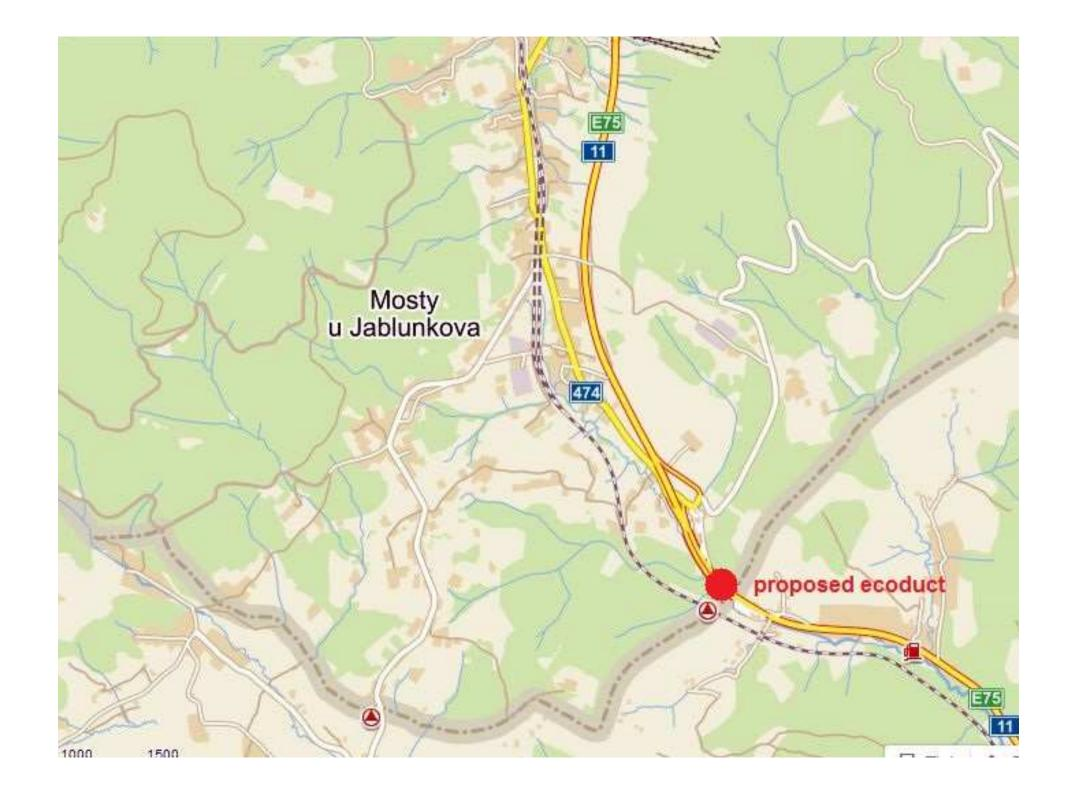


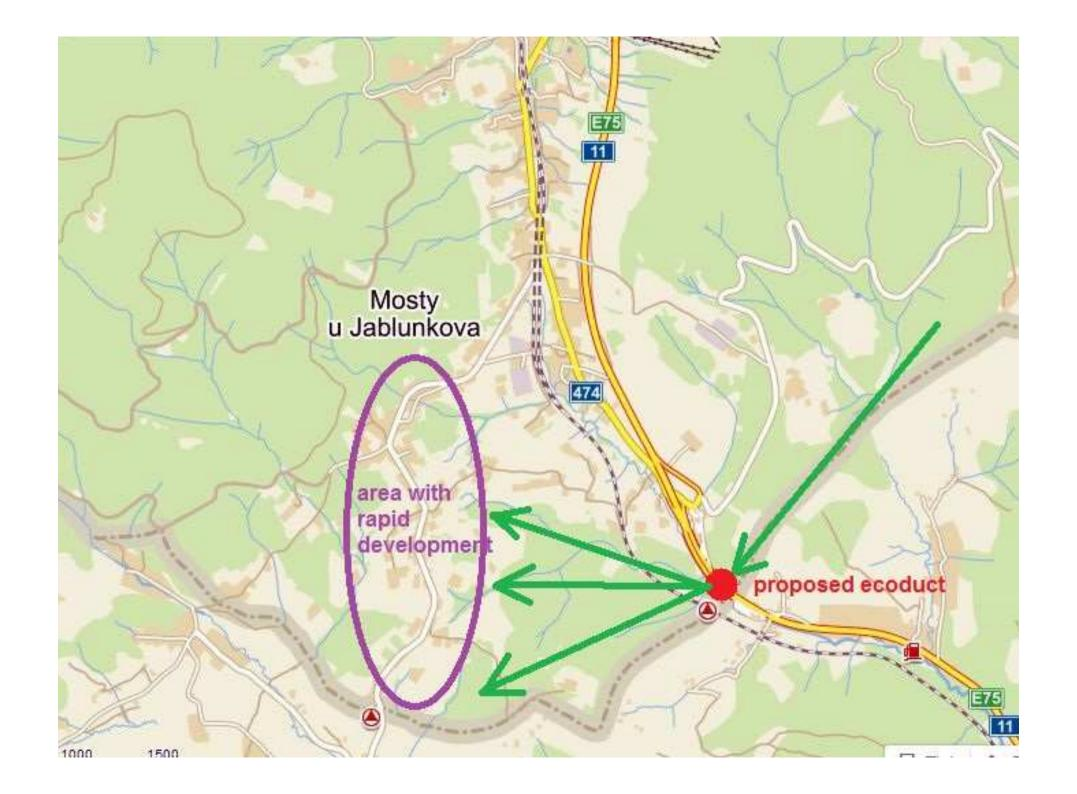


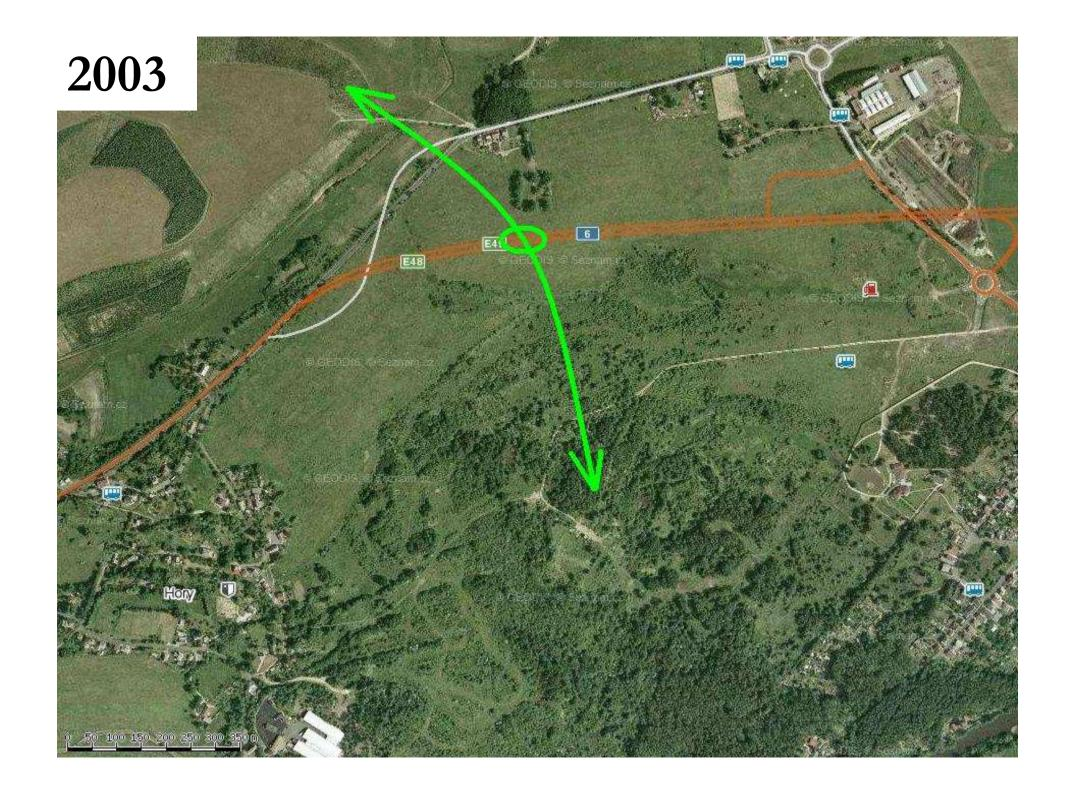






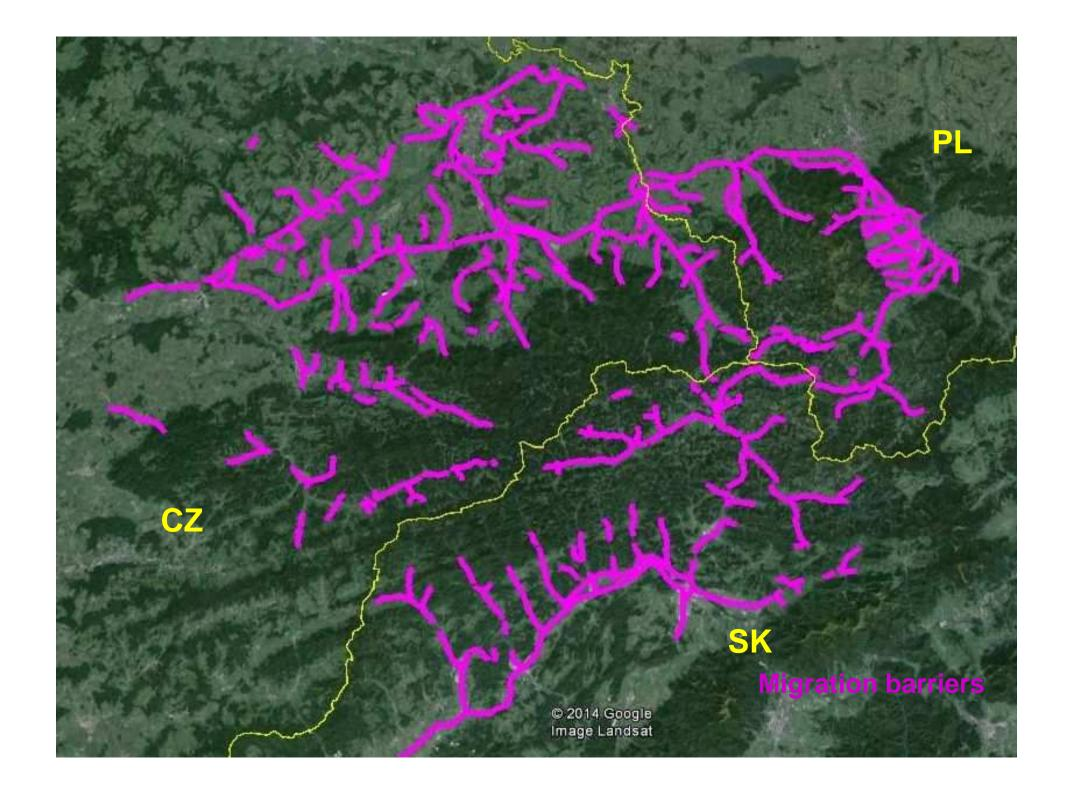


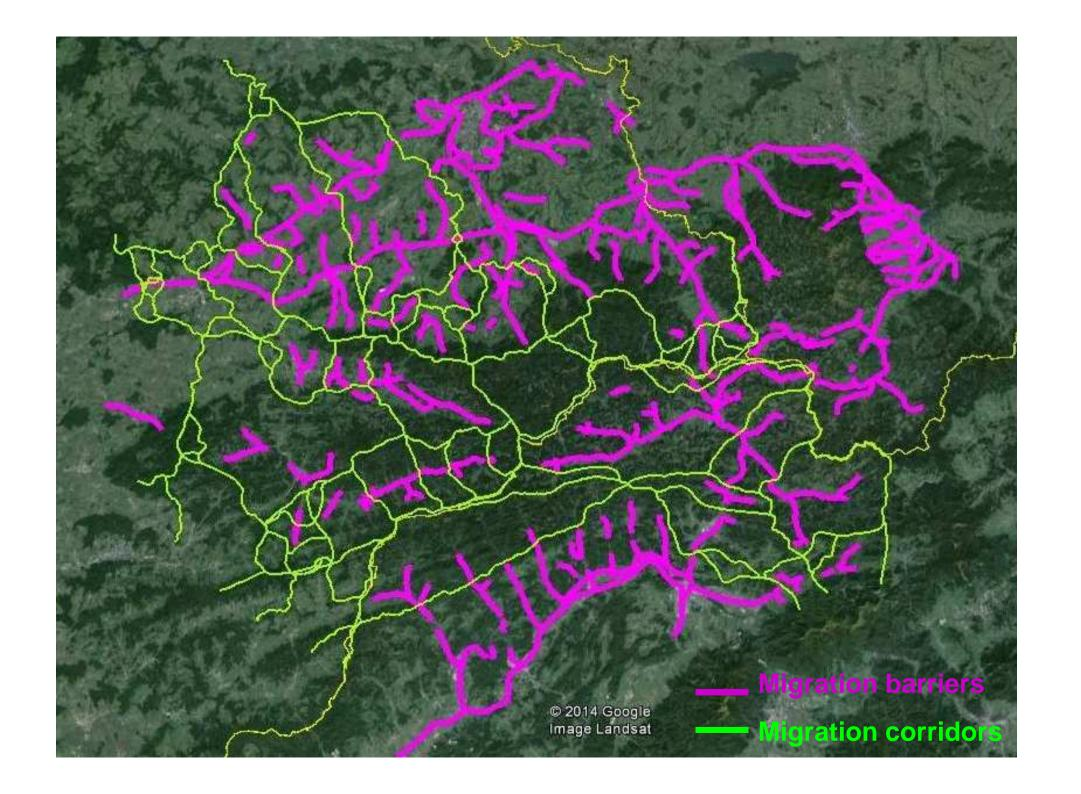












The change in nature conservation priorities:

protection of individuals → protection of habitat → protection of connnectivity

Current challenges for nature conservation in Carpathians:

- 1. identification of migration corridors for large carnivores (as umbrella species for other species of forest ecosystems) across the Carpathians (....partly done)
- 2. protection of migration corridors in spatial planning !!!!!!!!!







